



Welcome to a time capsule of your Motherland 19th & 20th century British / Guyana




Agricultural Hall and Post Office as it was circa



The Fire also consumed the Assembly Rooms (1945)



The 1945 fire which consumed Bookers Drug Store



Bandstand Seawall 1954



Beckwiths Hotel and Assembly Rooms 1870




Bishops High School




In centre is the drinking fountain by Booker's Drug Store; now the War Memorial and Carnegie Building



Cricket Club Bourda




The Cricket Grounds, later became the Parade Ground




Activity on Main Street near the Daily Chronicle Building; early 1950s



Eve Leary Garrison Barracks



Fire Brigade Station ca. 1922



Fort and Lighthouse engraving



Government House in the late 1800s or early 1900s



The Hand in Hand, Tower Hotel, Post office and Assembly Rooms



Hand in Hand circa 1905



Lamaha Canal 1870



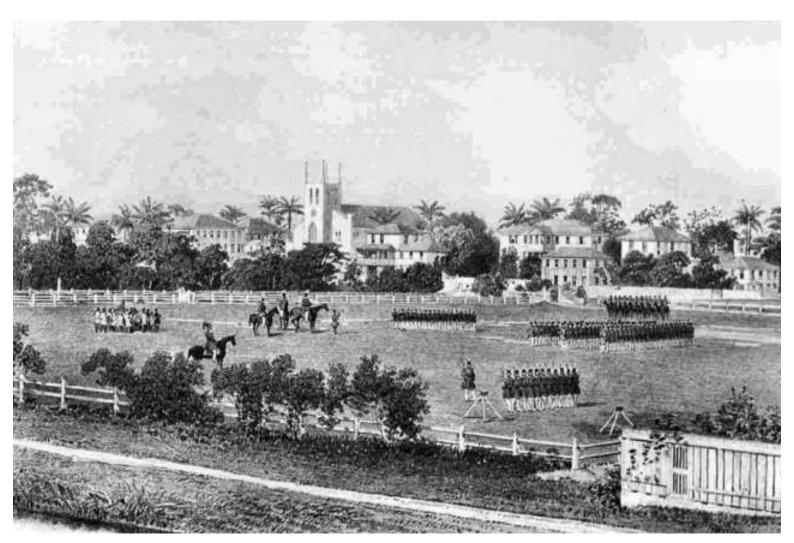
Lamaha Canal under construction



Legislative Session 1950s



Lighthouse built in 1830



Christ Church lies just behind the Parade Grounds used by the militia, circa 1850



Former Public Buildings completed 1834; now Parliament Building



Promenade Gardens and Cricket Ground 1870



Public Building Ceremony




Queens College Grammar School



Queens College Thomas Lands 1951




Railway Station circa 1885, was scrapped in 1971



Railway Yards Georgetown



At the Seawall, looking East, circa 1900s




At the Seawall, looking west; note the round house



Event near the Seawall, circa 1890s



Stabroek Market 1881




1930s Tower Hotel on Main Street



The early Tower Hotel which later became the Post Office




The centre of town as it was in the 1950s



An early photo of the view from the lighthouse



View from Lighthouse (another)



The End! Hope you did enjoy this historical tour of your Motherland

